

## **IMPORTANT NOTICE & DISCLAIMER**



The information contained in this presentation is in summary form and does not necessarily contain all information which may be material to the making of a decision in relation to Adriatic Metals Plc ("Adriatic" or the "Company"). This presentation should not form the basis of, or be relied on in connection with, any contract or investment decision in relation to any securities.

The information in this presentation is being furnished to you solely for your information and the contents of this presentation shall not be taken as any form of commitment on the part of any person to proceed with any transaction and will not form the basis of any contract.

This presentation does not involve or imply a recommendation or a statement of opinion in respect of whether to buy, sell or hold securities in the Company. The securities issued by the Company are considered speculative and there is no guarantee that they will make a return on the capital invested, that dividends will be paid on the shares or that there will be an increase in the value of the shares in the future.

The information contained in this presentation has not been independently verified. The Company does not make any representation or warranty, express or implied, as to the fairness, accuracy, correctness or completeness of the information, opinions and conclusions contained in this presentation.

Recipients of this presentation must make their own investigations and inquiries regarding all assumptions, risks, uncertainties and contingencies which may affect the future operations of the Company or the Company's securities. The Company does not purport to give financial or investment advice. No account has been taken of the objectives, financial situation or needs of any recipient of this document.

This presentation is not intended to be, and is not, a prospectus, product disclosure statement, offering memorandum or private placement memorandum for the purpose of Chapter 6D of the Corporations Act 2001. To the maximum extent permitted by law, the Company, its officers, employees and advisers expressly disclaim any responsibility for and make no warranties or representations as to the accuracy or completeness of the material contained in this presentation and exclude all liability whatsoever (including in negligence) for any loss or damage which may be suffered by any person as a consequence of any information in this presentation or any error or omission there from. The Company accepts no responsibility to update any person regarding any inaccuracy, omission or change in information in this presentation or any other information made available to a person nor any obligation to furnish the person with any further information. The presentation has not been approved in the United Kingdom by the Financial Conduct Authority (the "FCA") and does not constitute, or form part of, an admission document, listing particulars, a prospectus or a circular relating to the Company.

The content of information contained in the presentation has not been approved by an authorised person within the meaning of the Financial Services and Markets Act 2000 (**"FSMA"**). Reliance upon this presentation for the purpose of engaging in any investment activity may expose person relying on it individual to a significant risk of losing all of the property or other assets invested. If any person is in any doubt as to the contents of this presentation, they should seek independent advice.

The presentation is not a prospectus and should not be considered as an offer or invitation to acquire shares in Adriatic or any other financial product in any jurisdiction and neither this presentation nor anything in it shall form any part of any contract for the acquisition of Adriatic shares. The distribution of this presentation in jurisdictions outside the United Kingdom, Australia and New Zealand may be restricted by law and you should observe any such restrictions. In particular, this presentation is not an offer to sell, or a solicitation of an offer to buy, securities in the United States. Any shares described in this presentation have not been, and will not be, registered under the US Securities Act of 1933 and may not be offered or sold in the United States except in transactions exempt from, or not subject to, the registration of the US Securities Act and applicable US state securities law.

This presentation does not constitute an advertisement or a public offer of securities in any jurisdiction. Note, all figures are expressed in Australian dollars unless otherwise stated. You should be aware that the Company has its securities listed on the ASX and are also admitted to the Standard Segment of the Official List of the Financial Conduct Authority and to trading on the Main Market of the London Stock Exchange ("LSE"). The information in this presentation is subject to change without notice. Subject to any obligations under applicable law, the Company does not undertake any obligation to update any information in this presentation.

In accordance with ASX Listing Rule 5.23, the Company confirms that the Exploration Results disclosed in this presentation were first disclosed in accordance with ASX Listing Rule 5.7 in the Company's announcements dated 27 Apr 2018, 22 Jun 2018, 17 Jul 2018 and 2 Sept 2020. The Company confirms that it is not aware of any new information or data that materially affects the information included in the previous announcements.

In accordance with ASX Listing Rule 5.23, the Company confirms that the Mineral Resource estimate for Rupice and Veovaca and the Ore Reserve estimate for Vares were first disclosed in accordance with ASX Listing Rules 5.8 and 5.9 in the Company's announcement dated 15 October 2020. The Company confirms that it is not aware of any new information or data that materially affects the information included in the previous announcement and that all material assumptions and technical parameters underpinning the estimates in the previous announcement continue to apply and have not materially changed.

The Company is required to report reserves and resources in accordance with JORC 2012. You should note that while the Company's reserve and resource estimates comply with the JORC 2012, they may not comply with the relevant guidelines in other countries and, in particular, do not comply with (i) National Instrument 43-101 (Standards of Disclosure for Mineral Projects) of the Canadian Securities Administrators and (ii) Industry Guide 7, which governs disclosures of mineral reserves in registration statements filed with the US Securities and Exchange Commission. Information contained in this presentation describing the Company's mineral deposits may not be comparable to similar information made public by companies subject to the reporting and disclosure requirements of Canadian or US securities laws. In particular, Industry Guide 7 does not recognise classifications other than proven and probable reserves and, as a result, the SEC generally does not permit mining companies to disclose their mineral resources in SEC filings. You should not assume that quantities reported as "resources" will be converted to reserves under the JORC Code or any other reporting regime or that the Company will be able to legally and economically extract them.

This presentation contains certain statements which may constitute "forward looking statements". The forward looking statements in this presentation apply only as at the date of this presentation. Any forward looking statements in this presentation involve subjective judgment and analysis and are subject to significant uncertainties, risks and contingencies and other factors. Such risks may be outside the control of, and are unknown to the Company and its officers, employees, agents or associates. Forward-looking statements involve known and unknown risks, uncertainties and other factors which may cause the actual results, performance or achievements of Adriatic and/or its subsidiaries to be materially different from any future results, performance or achievements separameters. Such factors include, among others, general business, economic, competitive, political and social uncertainties; the actual results of current exploration activities; conclusions of economic evaluations; changes in project parameters as plans continue to be refined; possible variations of ore grade or recovery rates; failure of plant, equipment or processes to operate as anticipated; accident, labour disputes and other risks of the mining industry; and delays in obtaining governmental approvals or financing or in the completion of development or construction activities. Although Adriatic has attempted to identify important factors that could cause actual actions, events or results to differ materially from those described in forward-looking statements, there may be other factors that could cause actions, events or results to differ materially from those anticipated, estimated or intended. Forward-looking statements or obligation to update any forward looking statements. Adriatic undertakes no obligation to update forward-looking statements or political and social uncertainties and other risks of the mining industry; and delays in obtaining governmental approvals or financing or in the completion of development or construction activities.

News releases, presentations and public commentary made by Adriatic and its officers may contain certain statements and expressions of belief, expectation or opinion which are forward looking statements, and which relate, inter alia, to interpretations of exploration results to date and the Company's proposed strategy, plans and objectives or to the expectations or intentions of the Company's directors. Such forward-looking and interpretative statements involve known and unknown risks, uncertainties and other important factors beyond the control of the Company that could cause the actual performance or achievements of the Company to be materially different from such interpretations and forward-looking statements. Accordingly, the reader should not rely on any interpretations or forward-looking statements; and save as required by the exchange rules of the ASX and LSE or by applicable laws, the Company does not accept any obligation to disseminate any updates or revisions to such interpretations or forward-looking statements. The Company may reinterpret results to date as the status of its assets and projects changes with time expenditure, metals prices and other affecting circumstances.

## **REGIONAL SETTING – TETHYAN BELT**

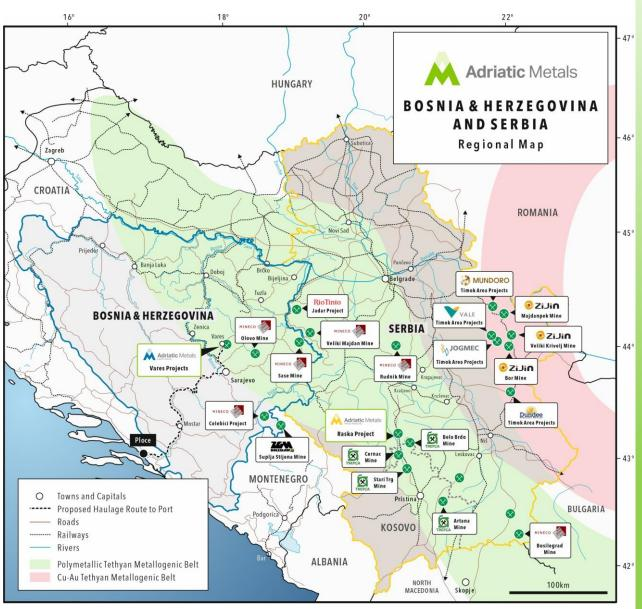
## A

### **REGIONAL GEOLOGY**

- Both of Adriatic's assets are in the highly prospective polymetallic Tethyan Metallogenic Belt
- The Tethyan belt is host to a number of Tier-1 deposits, attracting significant investment from;
  - Rio Tinto, Vale, Dundee Precious Metals, Zijin Mining, Mineco, Mundoro, and Fortuna Silver
- Strong mining history and highly skilled workforce
- Both Bosnia and Serbia positioned in south-eastern Europe with extensive access to rail networks linking European smelters and the seaborne market

## **US\$20M COMPANY EXPLORATION BUDGET FOR 2021**

- >US\$9m allocated to the Vares Project for:
  - 10,000m+ of diamond core drilling planned
  - Project-wide heliborne, close-spaced magnetic and radiometric geophysical survey over the entire project area
  - Field Geochemical Sampling
  - Other prospect-scale geophysical survey





## VARES PROJECT SETTING - GEOLOGY AND PROSPECTS

## A

#### **GEOLOGICAL ADVANTAGE**

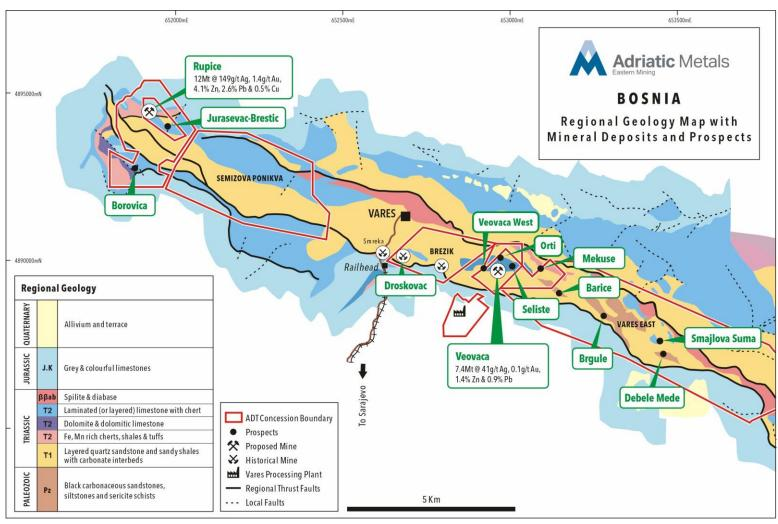
 Concessions cover the highly prospective Triassic sedimentary package

### LARGE CONCESSION AREA

- Proximal to numerous historic mining operations
- Largest ever mineral concession awarded in Bosnia at 41km<sup>2</sup> – following recent expansion by 32km<sup>2</sup>
- Prior to Adriatic, no modern exploration techniques have been used in the region

#### HIGHLY PROSPECTIVE

- All known deposits are hosted in the Triassic strata and the concessions cover almost the entire known Triassic belt within the Canton
- Exploration concessions cover the same lithological and structural setting as Adriatic's Rupice and Veovaca deposits
- Includes the historical Droskovac mine, which contains A+C1 historical resource
- Preliminary field mapping and sampling at Vares East Concession yielded sample results of up to 23% Copper & 54g/t Silver<sup>1</sup>



Map showing prospective inlier of Triassic sedimentary and volcanic rocks bound to the north by an older Ophiolite complex, and to the south by younger Cretaceous and Oligocene-Miocene cover

## VARES PROJECT - CURRENT JORC MINERAL RESOURCES



Rupice Mineral Resources, August 2020																			
JORC Classification	Tonnes (Mt)	Grades									Contained metal								
		Ag (g/t)	Au (g/t)	Zn (%)	Pb (%)	Cu (%)	Sb (%)	BaSO <sub>4</sub> (%)	AgEq (g/t)	ZnEq (%)	Ag (Moz)	Au (koz)	Zn (kt)	Pb (kt)	Cu (kt)	Sb (kt)	BaSO <sub>4</sub> (kt)	AgEq (Moz)	ZnEq (kt)
Indicated	9.5	176	1.6	4.9	3.1	0.5	0.2	29	580	18.6	54	500	465	294	52	21	2,730	177	1,771
Inferred	2.5	49	0.3	0.9	0.7	0.2	0.1	9	144	4.6	4	27	23	18	4	3	218	12	115
Total	12.0	149	1.4	4.1	2.6	0.5	0.2	25	499	16.1	58	526	488	312	56	24	2,948	193	1,926

Veovaca Mineral Resources, July 2019																	
JORC Classification	Tonnes (Mt)	Grades								Contained metal							
		Ag (g/t)	Au (g/t)	Zn (%)	Pb (%)	BaSO₄ (%)	AgEq (g/t)	ZnEq (%)	Ag (Moz)	Au (koz)	Zn (kt)	Pb (kt)	BaSO <sub>4</sub> (kt)	AgEq (Moz)	ZnEq (kt)		
Indicated	5.3	50	0.1	1.6	1.0	16	225	4.3	9	14	83	55	860	38	230		
Inferred	2.1	17	0.1	1.1	0.5	6	116	2.2	1	4	23	11	123	8	47		
Total	7.4	41	0.1	1.4	0.9	13	193	3.7	10	18	106	66	984	46	275		

#### **Combined Notes:**

- Mineral Resources are based on JORC Code definitions.
- It is the opinion of Adriatic Metals and the Competent Persons that all elements and products included in the metal equivalent formula have a reasonable potential to be recovered and sold.
- Metallurgical recoveries of 90% have been applied in the metal equivalent formula based on recent and ongoing test work results.
- Rows and columns may not add up exactly due to rounding.

#### Rupice Notes:

- A cut-off grade of 50g/t silver equivalent has been applied.
- AgEq Silver equivalent was calculated using conversion factors of 31.1 for Zn, 24.88 for Pb, 80.0 for Au, 1.87 for BaSO<sub>4</sub>, 80.87 for Cu and 80.87 for Sb. Metal prices used were US\$2,500/t for Zn, US\$2,000/t for Pb, \$150/t for BaSO<sub>4</sub>, \$2,000/oz for Au, \$25/oz for Ag, \$6,500/t for Sb and \$6,500 for Cu. ZnEg zinc equivalent is calculated using 1/31.1
- The applied formula was: AqEq = Aq(q/t) \* 90% + 31.1 \* Zn(%) \* 90% + 24.88 \* Pb(%) \* 90% + 1.87 \* BaSO<sub>2</sub>% \* 90% + 80 \* Au(q/t) \* 90% + 80.87 \* Sb(%) \* 90% + 80.87 \* Cu(%) \* Cu
- A bulk density was calculated for each model cell using regression formula BD = 2.745 + BaSO<sub>4</sub> \* 0.01793 + Pb \* 0.06728 Zn \* 0.01317 + Cu \* 0.1105 for the halo domain, BD = 2.7341 + BaSO<sub>4</sub> \* 0.01823 + Pb \* 0.04801 + Zn \* 0.03941 Cu \* 0.01051 for the fault zones and BD = 2.7949 + BaSO<sub>4</sub> \* 0.01599 + Pb \* 0.05419 + Zn \* 0.01169 + Cu \* 0.06303 for the low grade domain. Bulk density values were interpolated to the combined high-grade domain from 631 BD measurements.

#### Veovaca Notes:

- A cut-off grade of 0.6% ZnEq has been applied.
- ZnEq was calculated using conversion factors of 0.80 for lead, 0.08 for BaSO<sub>4</sub>, 1.80 for gold and 0.019 for silver, and recoveries of 90% for all elements. Metal prices used were US\$2,500/t for zinc, US\$2,000/t for lead, US\$1,400/oz for gold and US\$15/oz for silver. AgEq silver equivalent is calculated using 1/51.84
- The applied formula was: ZnEq = Zn% \* 90% + 0.8 \* Pb% \* 90% + 0.08 \* BaSO<sub>4</sub>% \* 90% + 1.8 \* Au(g/t) \* 90% + 0.019 \* Ag(g/t) \* 90%.
- A bulk density was calculated for each model cell using regression formula BD = 2.70855 + BaSO<sub>4</sub> \* 0.01487 + Pb \* 0.03311 + Zn \* 0.03493.

## RUPICE AND VEOVACA MINERALISATION STYLES




## Rupice - Massive Sulphide in Dolomitic Breccia



Mineralisation (from BR-3-18<sup>2</sup>) presents as lenticular zones of sulphide layers, clasts, and foliated masses. Sulphide is present as the dark material occurring with white barite.



Example of post-mineralisation carbonate veining (from BR-5-18<sup>3</sup>), which appear to be the last structures developed at Rupice



Also, from BR-5-18<sup>3</sup>, zones of massive pyrite are cut by sphalerite-chalcopyrite veins and lenses. Overprinting relationships between massive pyrite and other sulphides consistently indicate the pyrite formed prior to base metals.

## Veovaca - Massive Sulphide in Polymict Breccia<sup>1</sup>



The principal host to mineralisation is a poorly sorted polymict breccia, showing variation in clast type and size. Mineralisation is present in both matrix and clasts.



Barite occurs as sparry accumulations that comprise veins, fracture infill, and as acicular overgrowth of sedimentary matrix material, including layers comprised of fine-grained pyrite.



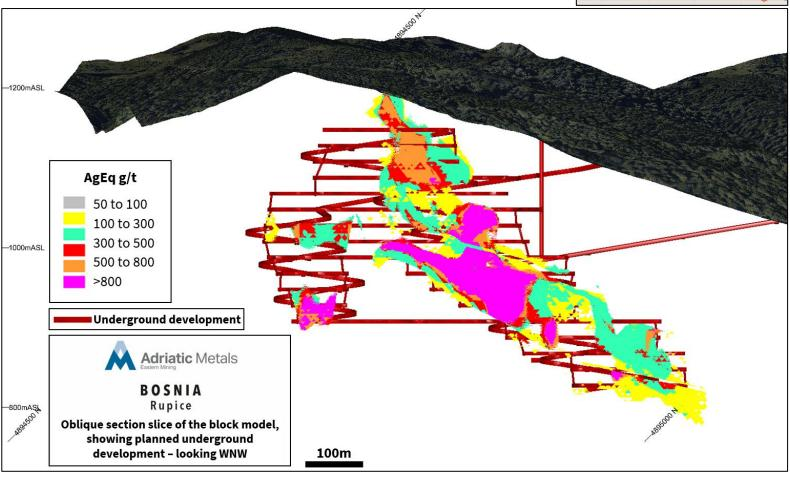
Sphalerite appears spatially close to barite but, in detail, overprints the barite.

## **RUPICE DEPOSIT**

# RUPICE DROSKOVAC-BREZIK VARES EAST VEOVACA VEOVACA

### **PROVEN & READY TO MINE**

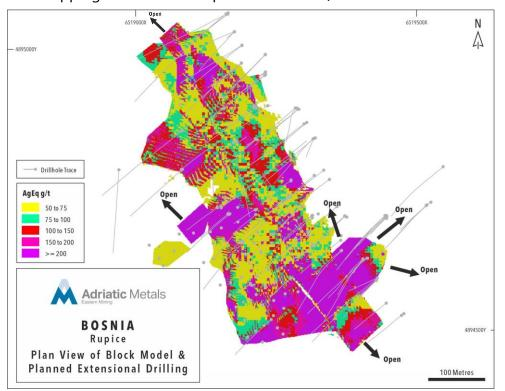
- Updated JORC Mineral Resource Estimate completed in August 2020<sup>1</sup> with 12Mt of polymetallic mineral resources at Rupice<sup>1</sup>
- Massive sulphide Ag, Zn, Pb, BaSO<sub>4</sub>, Au, Cu and Sb mineralisation hosted primarily in a stratiform brecciated dolomite host unit (replacement-style deposit)
- Mineralisation dips to the NE around 50° and plunges to the northwest and is open along strike towards NW & SE
- Dilational structures are interpreted as deep structures, bringing additional hot mineralising fluids and enhancing existing mineralisation in host rocks. These may also be responsible for brecciating and conditioning the host dolomite. The brecciated dolomite is thickest in area of maximum dilation
- Exploration work completed to date includes surface drilling, geological mapping, IP survey, gravity survey and close-spaced soil sampling



## **RUPICE DEPOSIT**

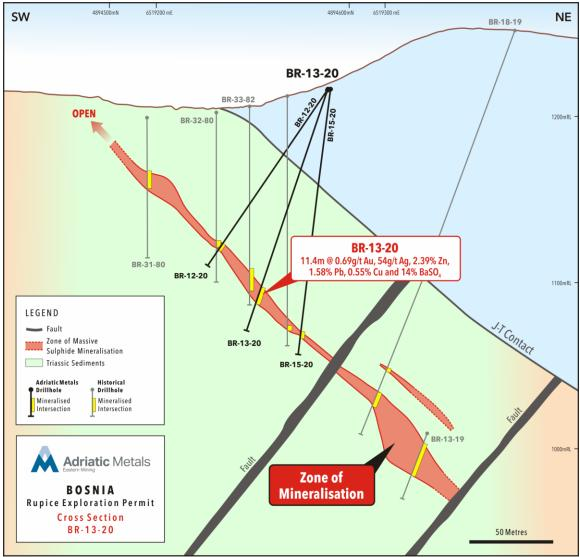
## RUPICE EXPLORATION UPSIDE

- Extensional drilling has the opportunity to increase the known resource at depth and along strike towards NW and SE
- The high-grade mineralisation is hosted in a brecciated dolomitic unit hosted within a flysch sedimentary sequence of alternating shales, cherts, dolomites, limestones and sandstones
- The prospective lithological sequence continues to depth (as seen by a 2020 deeper drilling campaign, and from field mapping of the wider Rupice license area)







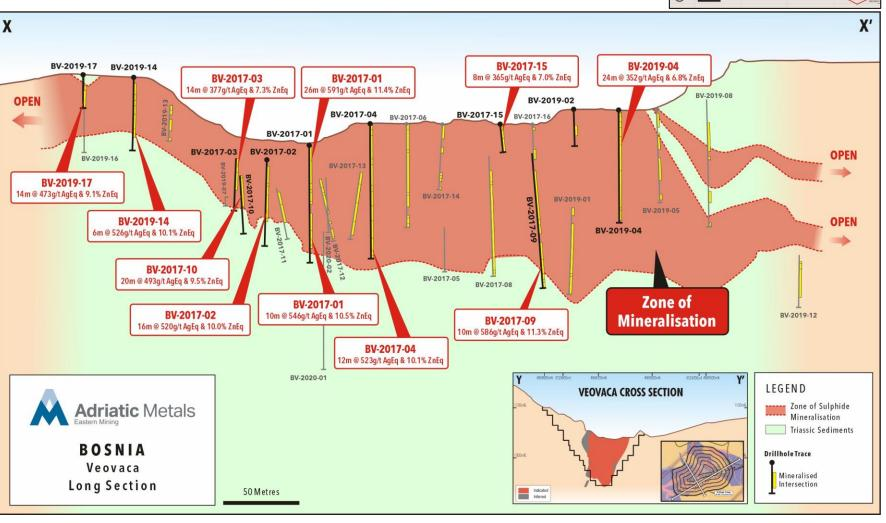


## **VEOVACA DEPOSIT**

## DROSKOVAC-BREZIK SEMIZOVA PONIKVA VARES EAST (A) 2.5km

### **VEOVACA**

- Historic past operating open pit mine
- Maiden open-pittable JORC Mineral Resource Estimate completed in June 2019
- Massive sulphide Aq, Zn, Pb, BaSO<sub>4</sub>, and Au mineralisation hosted in a synformal polymict breccia unit
- **Exploration** potential for repeats of known mineralisation exist
- The prospect, which are collectively known as the Droskovac-Veovaca Cluster (Veovaca West, Orti, Seliste, Droskovac, Brezik), surround the Veovaca deposit





10

## **EXPLORATION TARGET GENERATION METHODOLOGY**



## FOCUS OF EXPLORATION EFFORTS IN 2021 IS TO FIND REPEATS OF THE RUPICE-STYLE MINERALISATION

- In Q4 2020, the Company was granted an expanded concession area, increased from 9km² to 41km² covering the highly prospective Triassic sedimentary sequence
- In addition, to the greenfield areas within the original concession, this has generated a further 32 km<sup>2</sup> of previously unexplored prospective areas

#### PRINCIPAL EXPLORATION PATHFINDERS

- Analysis of the Company's extensive geochemical, geophysical and drilling dataset, over the Rupice & Veovaca deposits, has determined that potentially economic mineralisation is correlated with the following;
  - Surface sampling geochemistry exhibiting anomalous mercury, zinc, lead, arsenic and antimony
  - Distinct gravity and IP geophysical responses are associated with Massive sulphide mineralisation and associated alteration, as well as barite
  - Mineralisation is preferentially hosted in specific rock units; brecciated and karstic rocks at Rupice, and polmict breccias at Veovaca
  - Barite is intimately associated with the base and precious metal mineralisation

## PROCESS FLOW PATH FOR EXPLORATION TARGETING

Review historical information

Regional sampling (soil & stream sediments)

Regional/targeted geophysics

Mapping

Channel & rockchip sampling

Drilling

## **EXISTING TARGET – JURASEVAC-BRESTIC**

# RUPICE DROSKOVAC-BREZIK VARES EAST VEOVACA VARES EAST VEOVACA VARES EAST VEOVACA VEOV

## JURASEVAC-BRESTIC

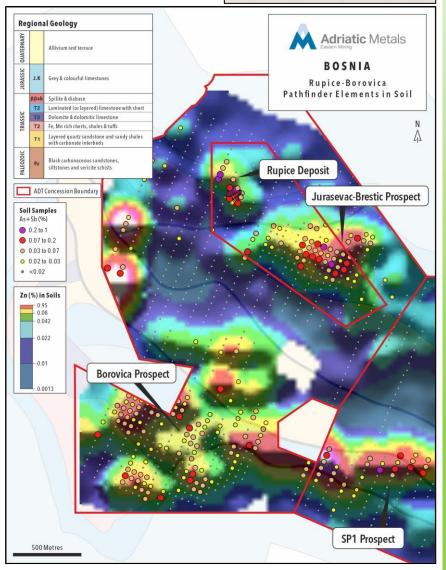
- 700m south-east of the Rupice deposit
- 18 drillholes drilled for 4,003m since 2018 (deepest 472m)
- 7 historical holes drilled for 1,334m
- Historically explored using surface drilling and underground exploration adits
- Minor exploitation of high-grade, narrow base and precious metal veins in the 1980's
- Similar sequence of prospective rocks as seen at Rupice
- 2018 gravity data was reprocessed in 2020, which identified an intense gravity high, which was subsequently drill-tested
- Drilling validated the gravity anomaly, but additional work is required to help target economic massive sulphide mineralisation

### **TARGET**

- Revisit the previously identified shallow high-grade mineralised veins and follow to depth
- Continue to drill test the 2020 gravity high

## THE 2021 WORK PROGRAM WILL FOCUS ON

- Open the historic underground adits and map the structures and known mineralisation
- Update the 3D geophysical models (IP and gravity)
- Conduct surface drilling based on analysis of the above data



## **EXISTING TARGET – BOROVICA**

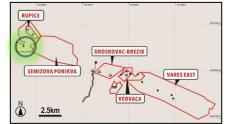
## BOROVICA

- 2km south of the Rupice deposit
- Large multi-element soil geochemical anomaly analogous to the Rupice signature
- Historically an area of interest by the Yugoslav state-owned exploration companies
- 10 shallow holes drilled, and numerous exploration adits completed in the 1960's all identifying Pb and Zn mineralisation\* (Ag not assayed)
- 565m over 6 drill holes drilled in 2020
- Drilling intersected anomalous silver at depth in brecciated dolomite
- Numerous ancient pits and digging are evident, with strong Rupice-style, multi-element surface geochemical responses

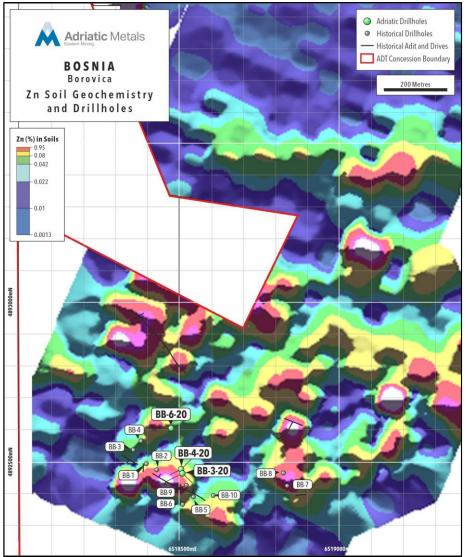
## THE 2021 WORK PROGRAM

Subject to land access agreements, the program will aim to find structurally hosted and Rupice-style mineralisation

- Map and sample around the Borovica prospect
- Conduct surface drilling based on analysis of the above data







## **EXISTING TARGET – DROSKOVAC-VEOVACA CLUSTER**

DROSKOVAC-BREZIK SEMIZOVA PONIKVA VARES EAST

Historically an area of focus for the Yugoslav state-owned exploration companies, with numerous Austro-Hungarian surface workings

### ORTI

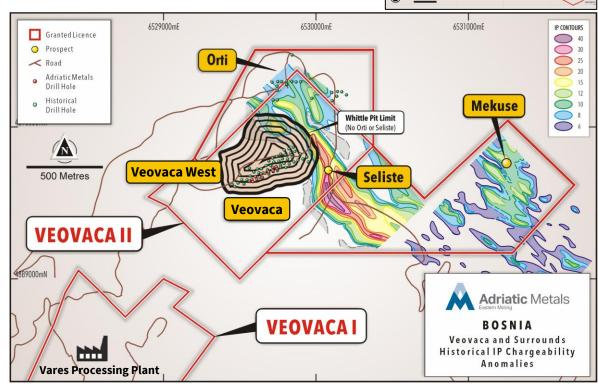
- Situated 600m north of the Veovaca open pit
- Historic drilling and exploration adits
- Close-spaced shallow holes drilled, trenching and exploration adits completed in the 1960's to 1980's. Historic resource calculation of B+C1+C2 of 332,000 tonnes @1.37% Pb and 1.90% Zn<sup>1</sup>

#### **SELISTE**

- Directly east of the Veovaca open pit
- Historic drilling
- Historic IP survey identified strong chargeable anomalies
- Multiple occurrences of Pb mineralisation reported in the historic drill data (only Pb assays available)

## **VEOVACA WEST**

- Historic drilling and mapping conducted
- Extensive Austro-Hungarian surface and underground workings seen in the same orientation as at Veovaca
- In 2020, ADT drilling completed 3 holes drilled for 518m stoped voids were encountered in some holes



- Continue the 2020 surface drilling of Veovaca West
- Drill test the Orti and Seliste prospects



<sup>1.</sup> The mineral resource estimate for the Orti prospect is a foreign estimate and is not reported in accordance with the JORC Code. A competent person has not done sufficient work to classify the foreign estimate as a mineral resource in accordance with the JORC Code. It is uncertain that following evaluation and/or further exploration work that the foreign estimates will be able to be reported as mineral resources in accordance with the JORC Code

## **NEW CONCESSION AREA TARGETS**

## M

#### SEMIZOVA PONIKVA CONCESSION

- Regional soil sampling has generated large scale anomalies in the recently granted Semizova-Ponikva concession with no known historic work
- A 2020 review of the Rupice deposit data set identified As and Sb as the principal pathfinder elements indicative of a prospective alteration system. These are strongly anomalous at the SP1 and SP2 prospects and coincide with Zn and Pb anomalies identified from recent soil sampling

### **BREZIK CONCESSION**

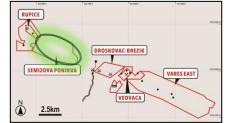
- Historically an area of interest, with base and precious metal, and barite mineralisation mined from a number of locations over a strike length of 3km
- All of these mined deposits have not been explored at depth, and are valid targets for additional base and precious metal discoveries

#### **Rupice Deposit Adriatic** Metals Jurasevac-Brestic Prospect BOSNIA Regional Map Showing Zinc Geochemistry in Soils **SP2 Prospect** SEMIZOVA PONIKVA **Borovica Prospect SP1 Prospect** Droskovac-Veovaca Cluster Regional Geology Allivium and terrace Droskovac Prospect JURASSIC Grey & colourful limestones Veovaca Deposit Zn (%) in Soils 0.95 Spilite & diabase - 0.08 VARES EAST Laminated (or layered) limestone with chert - 0.042 Dolomite & dolomitic limestone Fe, Mn rich cherts, shales & tuffs 0.022 Layered quartz sandstone and sandy shales with carbonate interbeds ADT Concession Boundary - 0.01 Vares East Precious & Base Metal Occurrence Black carbonaceous sandstones, Vares Processing Plant siltstones and sericite schists - 0.0013

## **VARES EAST CONCESSION**

- Same prospective Triassic stratigraphy and host rocks as Rupice and Droskovac-Veovaca cluster
- Multiple known precious and base-metal occurrences identified by field mapping
- Limited, to none, prior exploration across concession area

## **NEW TARGET - SEMIZOVA PONIKVA CONCESSION**



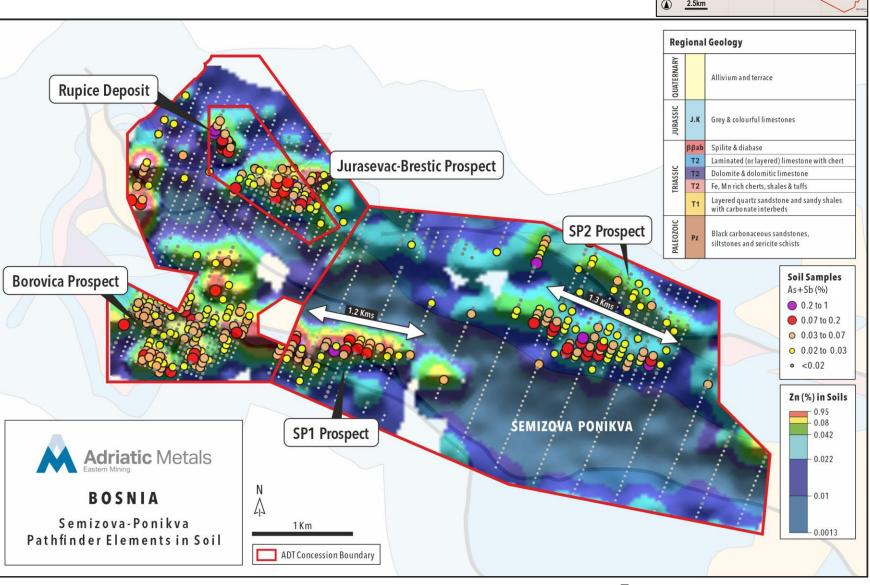
### SP1 & SP2 PROSPECTS

 Area directly east of the Rupice deposit and the Jurasevac-Brestic and Borovica prospects

### **TARGET**

 Soil sampling has identified two discrete targets with anomalous Zn, Pb and strong pathfinder As-Sb targets hosted in the same stratigraphic sequence as Rupice

- Complete infill soil sampling program
- Field reconnaissance, mapping and target ranking
- Complete additional surface works (trenching and drilling) based on these findings



## **NEW TARGET – VARES EAST CONCESSION**



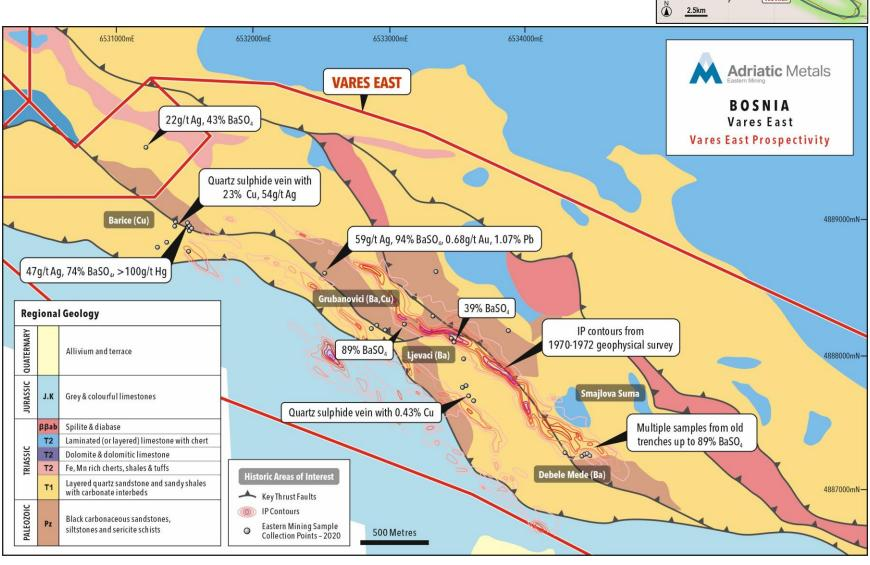
## **VARES EAST**

 Historically an area of interest by the Yugoslav state-owned exploration companies. Mapping, surface sampling and IP surveys historically conducted

### **TARGET**

- Field reconnaissance by Adriatic in 2020 has highlighted numerous areas of interest with analogous geochemistry and geological setting to the Rupice deposit
- Step-up drill and channel targets exist

- Map and sample the current identified prospects of Barice, Grubanovici, Debele Mede and Smajlova Suma
- Follow up channel sampling and drilling of these prospects





## **NEW TARGET – BREZIK CONCESSION**

# RUPICE SEMIZOVA PONIKVA DROSKOVAC-BREZIK VARES EAST VEOVACA 2.5km

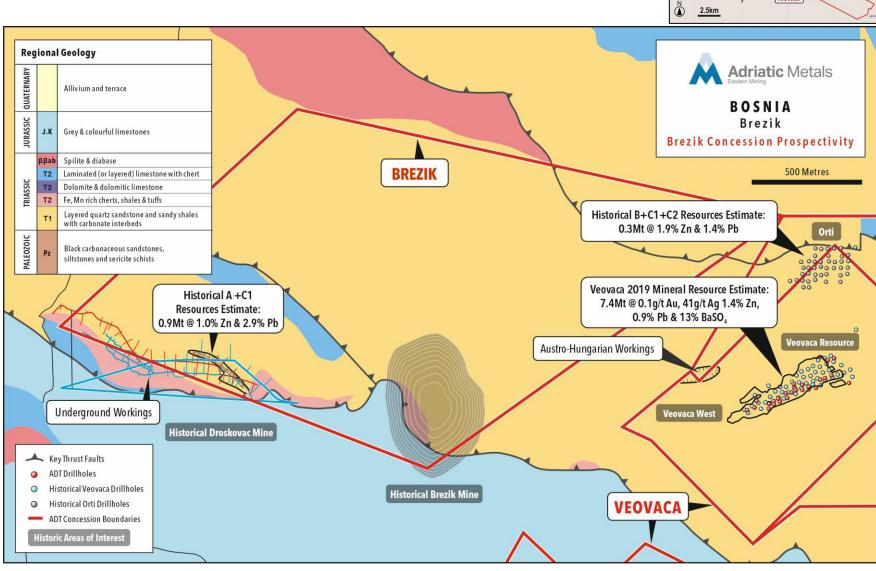
## **BREZIK**

- 2.5km west of the Veovaca deposit
- Main area of interest is the historic Droskovac mine, where an historical Pb and Zn resource was defined
- The Company continues to assess and acquire prospective land around the existing concessions

### **TARGET**

 Step out from historically identified resources and near-surface base and precious metal mineralisation

- Open, map and sample the historic underground workings
- Identify targets with validated historical data and recent surface mapping and sampling
- Conduct drilling based on analysis of the above data







# **Adriatic** Metals

PAUL CRONIN
CEO & MANAGING DIRECTOR

PHILLIP FOX
CHIEF GEOLOGIST

THOMAS HORTON

HEAD OF CORPORATE DEVELOPMENT & INVESTOR RELATIONS